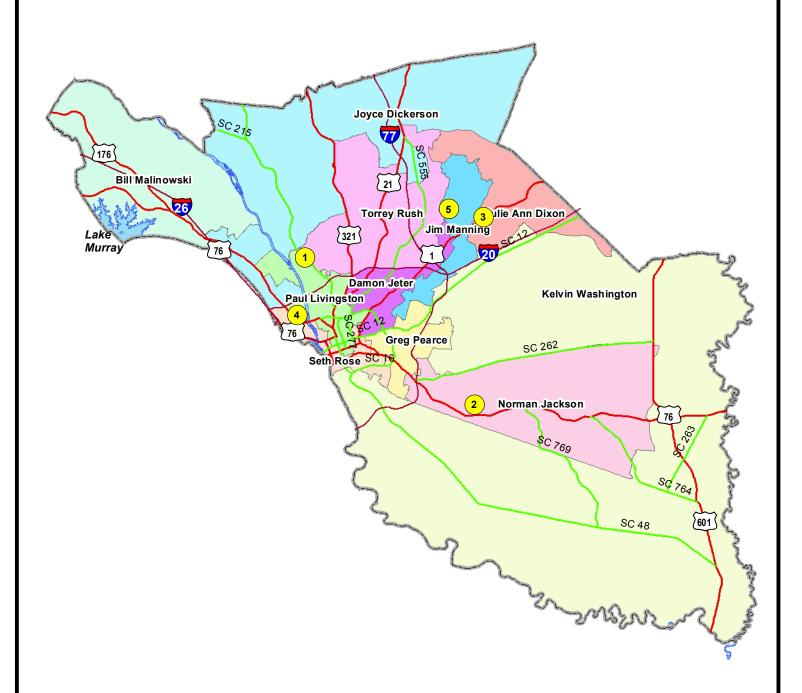
RICHLAND COUNTY PLANNING COMMISSION



DECEMBER 1, 2014

RICHLAND COUNTY PLANNING COMMISSION DECEMBER 1, 2014



	CASE NO.	APPLICANT	TMS NO.	LOCATION	DISTRICT
	1. 14-36 MA	David Wheeler	07700-03-35	7640 Monticello Rd.	Rush
	2. 14-37 MA	Ken Simmons	21800-01-03/14, 21900-09-08	Trotter Rd.	Jackson
	3. 14-38 MA	George Goff	22909-04-01 & 22905-06-10	1117 & 1105 Sparkleberry Lane Ext.	Dixon
ľ	4. 14-39 MA	Tobias Ward	07308-05-08 & 07308-05-02/03	1335 Elm Abode Terr.	Livingston
	5. 14-40 MA	Carl Parrott	20100-02-26	908 North Brickyard Rd.	Manning

RICHLAND COUNTY PLANNING COMMISSION

Monday, December 1, 2014 Agenda 1:00 PM

2020 Hampton Street 2nd Floor, Council Chambers

ADMINISTRATIVE DEFERRAL

STAFF	Geonard PriceDeputy Amelia R. Linder, Esq	Planning Director Planning Director/Zoning Administrator Attorney
	,	Planning Services Manager
	NOTICE ANNOUNCEMENT	Patrick Palmer, Chairman

PRESENTATION OF MINUTES FOR APPROVAL

November 2014 Minutes

ADOPTION OF THE AGENDA

ROAD NAMES [ACTION]

MAP AMENDMENTS [ACTION]

1. Case #14-36 MA

David Wheeler GC to RS-LD (1.30 acres) 7640 Monticello Rd. TMS# 07700-03-35

2. Case # 14-37 MA

Ken Simmons

PDD to PDD (89.2 acres)

Trotter Rd.

TMS# R21800-01-03/14, R21900-09-08

Page 1

3. Case # 14-38 MA

George Goff

HI to GC (15.39 acres)

1117 & 1105 Sparkleberry Lane Ext.

TMS# 22909-04-01 & 22905-06-10

Page 9

- 4. Case # 14-39 MA
 Tobias Ward
 RS-LD to PDD (2.9 acres)
 1335 Elm Abode Terr.
 TMS# 07308-05-08
 Page 21
- 5. Case # 14-40 MA Carl Parrott RS-LD to OI (3.5 acres) 908 North Brickyard Rd TMS# 20100-02-26 Page 31

TEXT AMENDMENTS [ACTION]

1. AN ORDINANCE AMENDING THE RICHLAND COUNTY CODE OF ORDINANCES; CHAPTER 26, LAND DEVELOPMENT; ARTICLE VII, GENERAL DEVELOPMENT, SITE, AND PERFORMANCE STANDARDS; SECTION 26-173, OFF-STREET PARKING STANDARDS; SUBSECTION (F), PARKING OF RECREATIONAL VEHICLES, BOATS, AND TRAVEL TRAILERS; SO AS TO ADD UTILITY TRAILERS. Page 39

COMPREHENSIVE PLAN [ACTION]

1. AN ORDINANCE UPDATING THE 2009 COMPREHENSIVE PLAN THROUGH THE ADOPTION OF A NEW PLAN FOR THE COUNTY OF RICHLAND, PURSUANT TO THE STATE OF SOUTH CAROLINA COMPREHENSIVE PLANNING ENABLING ACT OF 1994. Page 41

OTHER BUSINESS

1. ADOPTION OF THE 2015 CALENDAR

DIRECTOR'S REPORT OF ACTION

- 1. ZONING PUBLIC HEARING REPORT
- 2. DEVELOPMENT REVIEW TEAM REPORT

ADJOURNMENT

**The Planning Commission is a recommending body to Richland County Council.
Recommendations for "Approval" or "Disapproval" are forwarded to County Council for their consideration at the Zoning Public Hearing. The Zoning Public Hearing is another opportunity to voice your opinion for or against a rezoning or amendment to the Land Development Code and is open to the public. Check the County's website for dates and times.**



2020 Hampton St., 1st Floor Columbia, SC 29204-1002 Phone: (803) 576-2190

Fax: (803) 576-2182 www.rcgov.us

TO: Planning Commission Members; Interested Parties

FROM: Alfreda W. Tindal, E9-1-1 Addressing Coordinator Specialist

DATE: November 20, 2014

SUBJECT: December's Street Name(s) Approval Request

Pursuant Section 6-29-1200 (A), SC Code of Laws requires the Planning Commission to approve street names. Specifically, states "...A local planning commission created under the provisions of this chapter shall, by proper certificate, approve and authorize the name of a street or road laid out within the territory over which the commission has jurisdiction..."

The proposed street name(s) listed below has/ have been reviewed and meet(s) the Enhanced 9-1-1 emergency road naming requirements.

Action Requested: The Planning Commission Board approval.

PROPOSED STREET NAME(S)	APPLICANT/CONTACT	DEVELOPEMENT NAME	PROPERTY TMS#	COUNCIL DISTRICT (HONORABLE)
 Branch Creek Drive Fly Cast Lane Stone Fly Lane Troutman Lane 	Mike Dinkins, Civil Engineering of Columbia	Proposed Oaks at Branch Creek	R02416-01-017 R02509-04- 02 & 03; R02412-02-02 &06	Bill Malinowski (1)





Richland County Planning & Development Services Department

Map Amendment Staff Report

PC MEETING DATE: December 1, 2014

RC PROJECT: 14-37 MA
APPLICANT: Ken Simmons

LOCATION: Trotter Rd and Garners Ferry Rd

TAX MAP NUMBER: R21800-01-03, 14, and R21900-09-08

ACREAGE: 89.2 acres

EXISTING ZONING: PDD PROPOSED ZONING: PDD

PC SIGN POSTING: November 14, 2014

Staff Recommendation

Approval

Background

Zoning History

The original zoning of the parcel as adopted September 7, 1977 was Rural District (RU). The subject parcel was rezoned to Planned Development District (PDD) in 2005 under Ordinance Number 016-05HR (case number 05-32MA).

Zoning History for the General Area

A parcel southeast of the site was rezoned from RU to General Commercial (GC) District under ordinance number 058-12HR (case number 12-27MA).

A parcel adjacent east of the site was rezoned from RU to Planned Development (PDD) District under ordinance number 016-05HR (case number 05-89MA).

A parcel east of the site adjacent to the Garners Ferry Sports Complex was rezoned from RU to General Commercial (GC) District under ordinance number 019-02HR (case number 02-42MA).

A parcel west of the site was rezoned from RU to General Commercial (GC) District under ordinance number 051-04HR (case number 04-60MA).

A parcel southeast of the site was rezoned from RU to Office and Institutional (OI) District under ordinance number 061-03HR (case number 04-09MA).

A parcel east of the site was rezoned from RU to Planned Development (PDD) District under ordinance number 057-07HR (case number 07-28MA).

Zoning District Summary

The Planned Development (PDD) District is intended to allow flexibility in development that will result in improved design, character, and quality of new mixed-use developments, and that will preserve natural and scenic features of open spaces. Planned Development Districts must involve innovation in site planning for residential, commercial, institutional, and/or industrial developments within the district. Such developments must be in accordance with the comprehensive plan for the county, and in doing so, may provide for variations from the regulations of the county's zoning districts concerning use, setbacks, lot size, density, bulk, and other such requirements.

Direction	Existing Zoning	Use
North:	RS-MD and RU	Single-family residences
South:	RU	Undeveloped
East:	PDD/RU	Undeveloped/undeveloped
West:	GC/RU	Commercial use/undeveloped/residential

Discussion

Parcel/Area Characteristics

The PDD parcels have frontage along Garners Ferry Road and Trotter Road. The site is undeveloped, with gentle slopes, some wooded areas and some cleared for agriculture, no sidewalks or streetlights along Garners Ferry Road and Trotter Road.

The overall PDD identifies 89.2 total acres with a current residential yield as 376 units at 4.39 dwelling units per acre (du/ac). The rezoning proposes 78.7 acres of residential and 351 total allowable dwelling units. The proposed PDD will increase the commercial acreage from 1.7 acres to 5.7 acres. The proposed changes would decrease the residential yield from 376 units to 351 units. Though the total number of residential units will decrease, the total dwelling units per acre will increase from 4.39du/ac to 4.45 du/ac.

	Proposed PDD A	mendments	
Land Use	Existing Acreage	Proposed Acreage	Acreage Change
Open Space	7.7	3.7	-4
Single Family Residential	65.9	78.7	+ 12.8
Multi-Family Residential	9.1	0	-9.1
Commercial Development	1.7	5.7	+4
Road R-O-W	5.3	1.1	-4.2

Public Services

Water would be provided by the City of Columbia and sewer would be provided by Richland County. There is a fire hydrant located along Garners Ferry Road. The Lower Richland fire station (station number 22) is located on Lower Richland Boulevard, approximately .8 miles east of the subject parcel.

Plans & Policies

The <u>2009 Richland County Comprehensive Plan "Future Land Use Map"</u> designates the area as **Suburban** in the **Southeast Planning Area**.

<u>Objective</u>: "Residential areas are encouraged to contain a mix of residential and civic land uses. Existing single family developments may be adjacent to multifamily or a PDD including a buffer from higher intensity uses. Residential developments should occur at medium densities of 4-8 dwelling units per acre."

<u>Compliance</u>: The proposed PDD would allow for 4.45 dwelling units per acre which meets the objective of 4-8 dwelling units per acre

Southeast Richland Neighborhood Master Plan (SERN)

The subject parcel is located just west of the SERN boundary and outside of the area designated for the Plan. The recommendations and guidelines outlined in the SERN would not be applicable to the subject parcel at this time.

Lower Richland Master Plan (LRMP)

The subject parcel would be part of the LRMP area, and is identified as the "Suburban Transition Area." The Suburban Transition Area is categorized by the presence of existing infrastructure, and its proximity to Fort Jackson and to Columbia's suburban footprint. Furthermore, the LRMP supports the Southeast Richland Neighborhood Master Plan (SERN)'s recommendation that development in this area should be a concentrated mix of uses that offer commercial, retail and residential spaces. This Plan suggests guided development that provides small-scale pockets of commercial uses connected to multi-family and single-family housings by sidewalks, plazas and other pedestrian-friendly walkways.

Traffic Characteristics

The 2013 SCDOT traffic count (Station # 170) located adjacent to the subject parcel on Garners Ferry Road identifies 24,200 Average Daily Trips (ADT's). Garners Ferry Road is classified as a four lane divided principal arterial, maintained by SCDOT with a design capacity of 33,600 ADT's. This segment of Garners Ferry Road is currently operating at Level of Service (LOS) "B".

There are no planned or programmed improvements for this section of Garners Ferry Road, either through SCDOT or the County Penny Sales Tax program.

Conclusion

The parcels north and west of the site contain residential uses. The parcels located north are zoned Residential Single-family Medium Density (RS-MD) and are mostly developed residentially. The southernmost portion of the proposed PDD is adjacent to a GC parcel with established commercial uses. The proposed request is in compliance with the Comprehensive Plan, as it provides a mix of uses, open space and a density between the ranges of 4–8 units per acre. In addition it is in compliance with the LRMP.

Approval of the rezoning request would not be out of character with the existing, surrounding, development pattern and zoning districts for the area. Staff believes that the proposed rezoning would be consistent with the intentions of the Comprehensive Plan.

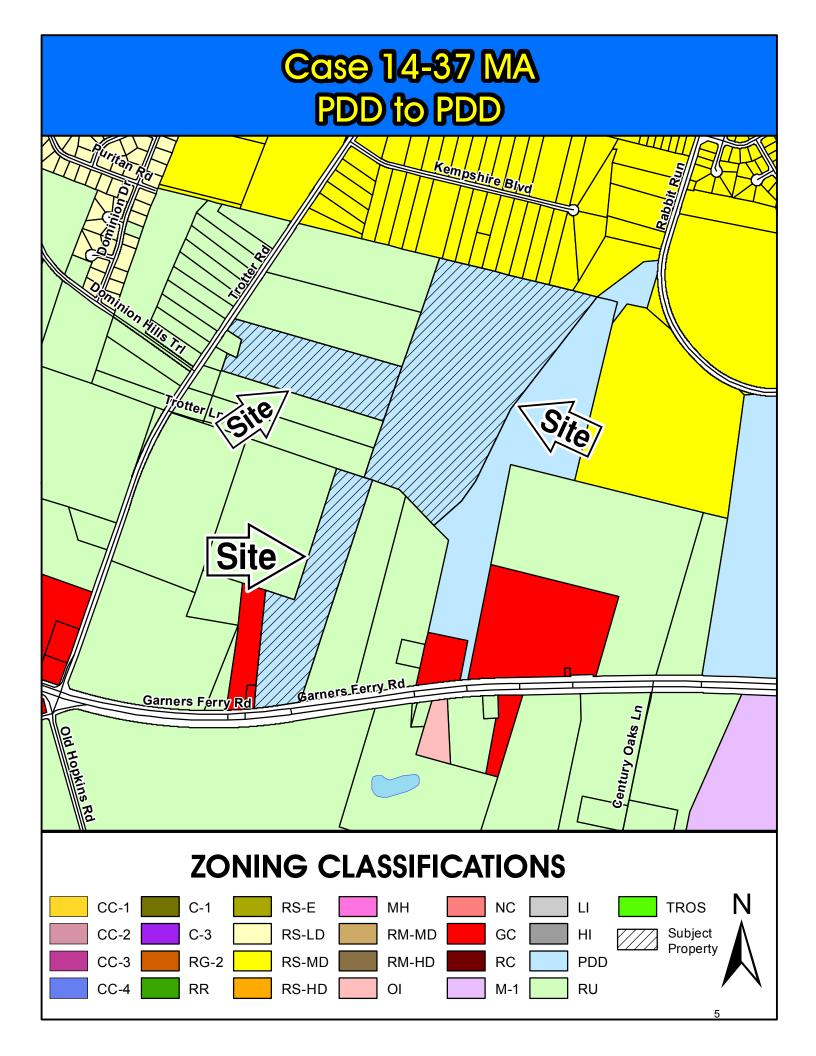
For these reasons, staff recommends **Approval** of this map amendment.

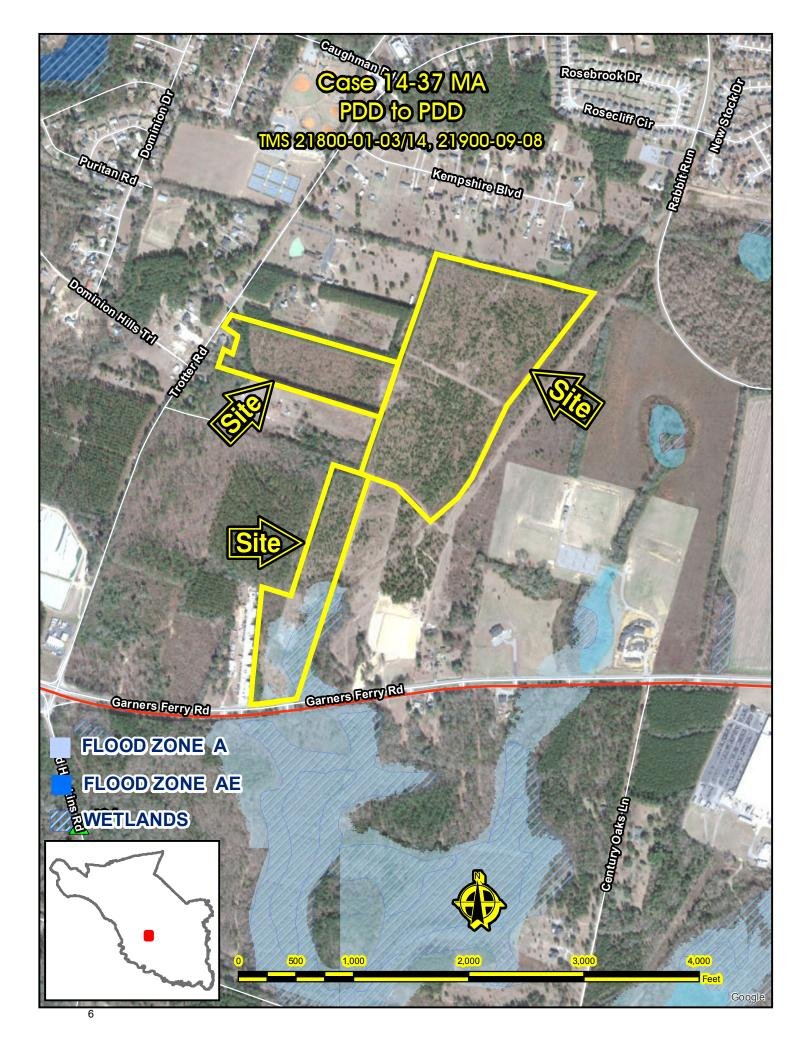
Zoning Public Hearing Date

December 16, 2014.

Proposed PDD Conditions

- a) The Farms on McCords Ferry dated 10-17-14 shall adhere to the Richland County Land Development Code as amended through 7-15-14.
- b) Proposed changes to the approved <u>Master Plan</u> shall be subject to the requirements of Section 26-59 (j) of the Richland County Land Development Code.
- c) Richland County shall not be responsible for the enforcement of any deed restrictions imposed by the applicant, the developer, or their successors in interest.
- d) All the conditions described herein shall apply to the applicant, the developer and/or their successors in interest.
- e) In the amended Commercial Land Use District Parcel A as designated by the Amendment Dated 10/17/14 THE FARM on McCord's Ferry PUD 1-R, there shall be no more than five point seven (5.7) total acres dedicated to commercial uses.
- f) In the amended Residential Land Use District Parcel B as designated by the Amendment Dated 10/17/14 THE FARM on McCord's Ferry PUD 1-R, there shall be no more than thirty five point four (35.4) total acres dedicated to single-family uses with a maximum of 195 units.
- g) In the amended Residential Land Use District Parcel C as designated by the Amendment Dated 10/17/14 THE FARM on McCord's Ferry PUD 1-R, there shall be no more than forty three point three (43.3) total acres dedicated to single-family uses with a maximum of 156 units.






CASE 14-37 MA From PDD to PDDD

TMS# R21800-01-03/14, R21900-09-08

Trotter Rd & Garners Ferry Rd





17



Richland County Planning & Development Services Department

Map Amendment Staff Report

PC MEETING DATE: December 1, 2014

RC PROJECT: 14-38 MA APPLICANT: George Goff

LOCATION: 1105 & 1117 Sparkleberry Lane Extension

TAX MAP NUMBER: R22909-04-01 & R22905-06-10

ACREAGE: 15.39
EXISTING ZONING: HI
PROPOSED ZONING: GC

PC SIGN POSTING: November 14, 2014

Staff Recommendation

Approval

Background

Zoning History

The original zoning as adopted September 7, 1977 was Heavy Industrial District (M-2). With the adoption of the 2005 Land Development Code the M-2 District was designated Heavy Industrial District (HI).

Zoning District Summary

The General Commercial (GC) District is intended to accommodate a variety of commercial and non-residential uses characterized primarily by retail, office, and service establishments oriented primarily to major traffic arteries or extensive areas of predominantly commercial usage.

No minimum lot area, except as required by DHEC. The maximum allowed density for residential uses is sixteen (16) dwelling units per acre.

Based upon a gross density calculation, the maximum number of units for this site is approximately: 246 dwelling units.

Direction	Existing Zoning	Use
North:	M-1/M-1	Retail Uses/ Place of Worship
South:	M-1/M-1	Restaurants/Retail Uses
East:	HI	Manufacturing (Metso Industries)
West:	HI/HI	Major Auto Repair/ HVAC Services

Discussion

Parcel/Area Characteristics

The parcels only have frontage along Sparkleberry Lane Extension. The largest parcel contains a vacant warehouse structure and an undeveloped lot currently utilized for parking, little vegetation and very little slope. There are sidewalks along the road frontage, but no streetlights along this section of Sparkleberry Lane Extension. The immediate and surrounding areas are primarily characterized by commercial and industrial uses. The surrounding parcels are zoned Light Industrial (M-1) District, Heavy Industrial District (HI) and GC District. Along the southernmost boundary of the property is a railroad track with associated right of way.

The County's Economic Development Director was contacted regarding this application and indicated that GC would be more suitable at this location.

Public Services

The subject parcels are within the boundaries of School District Two. Spring Valley High School is .19 miles south west of the subject parcels on Sparkleberry Lane. Water would be provided by the City of Columbia and sewer would be provided by East Richland County Public Service District. There is a fire hydrant west of the subject parcels on Mill Field Road. The Sandhill fire station (station number 21) is located on Sparkleberry Lane, approximately .55 miles south of the subject parcels.

Plans & Policies

The <u>2009 Richland County Comprehensive Plan "Future Land Use Map"</u> designates this area as **Priority Investment Area** in the **North East Planning Area**.

Priority Investment Area

<u>Objective</u>: "Commercial/Office activities should be located along arterial roads, traffic junctions, or areas where existing commercial and office uses are located."

Compliance: The proposed zoning is located near existing commercial uses.

Proposed 2014 Comprehensive Plan

The draft 2014 Richland County Comprehensive Plan, "PUTTING THE PIECES IN PLACE", designates this area as **Mixed-Use Corridor**.

The proposed change would also comply with the proposed draft 2014 Richland County Comprehensive Plan recommendations. Although the 2014 draft Comprehensive Plan has not been adopted, staff feels it is important to consider the draft plan's recommendations where they may impact current decisions, given the amount of public input and long-range visioning that has recently occurred.

Traffic Characteristics

The 2013 SCDOT traffic count (Station # 117) located southwest of the subject parcel on Two Notch Road identifies 30,800 Average Daily Trips (ADT's). Two Notch Road is classified as a five lane undivided principal arterial, maintained by SCDOT with a design capacity of 33,600 ADT's. This segment of Two Notch Road is currently operating at Level of Service (LOS) "C".

There is no traffic count station on Sparkleberry Lane Extension; however, 2013 SCDOT traffic count (Station #447) located on Sparkleberry Lane south of Two Notch Road identifies 11,700 Average Daily Trips (ADT's). Sparkleberry Lane is classified as a two lane undivided collector, maintained by SCDOT with a design capacity of 8,600 ADT's. This segment of Sparkleberry Lane is currently operating at Level of Service (LOS) "F".

There are no planned improvements for Two Notch Road or Sparkleberry Lane in this area, either through SCDOT or the County Penny Tax program.

Conclusion

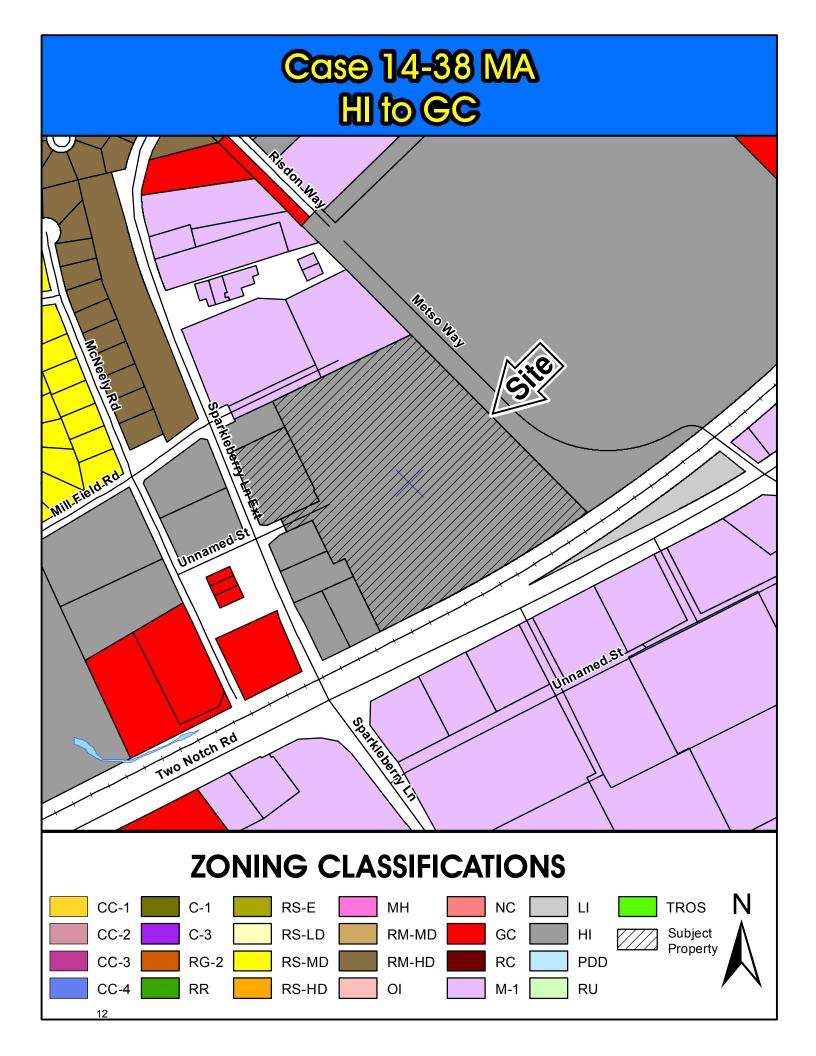
Approval of the rezoning request would be consistent with the character of the existing, surrounding, commercial development pattern and zoning districts for the area.

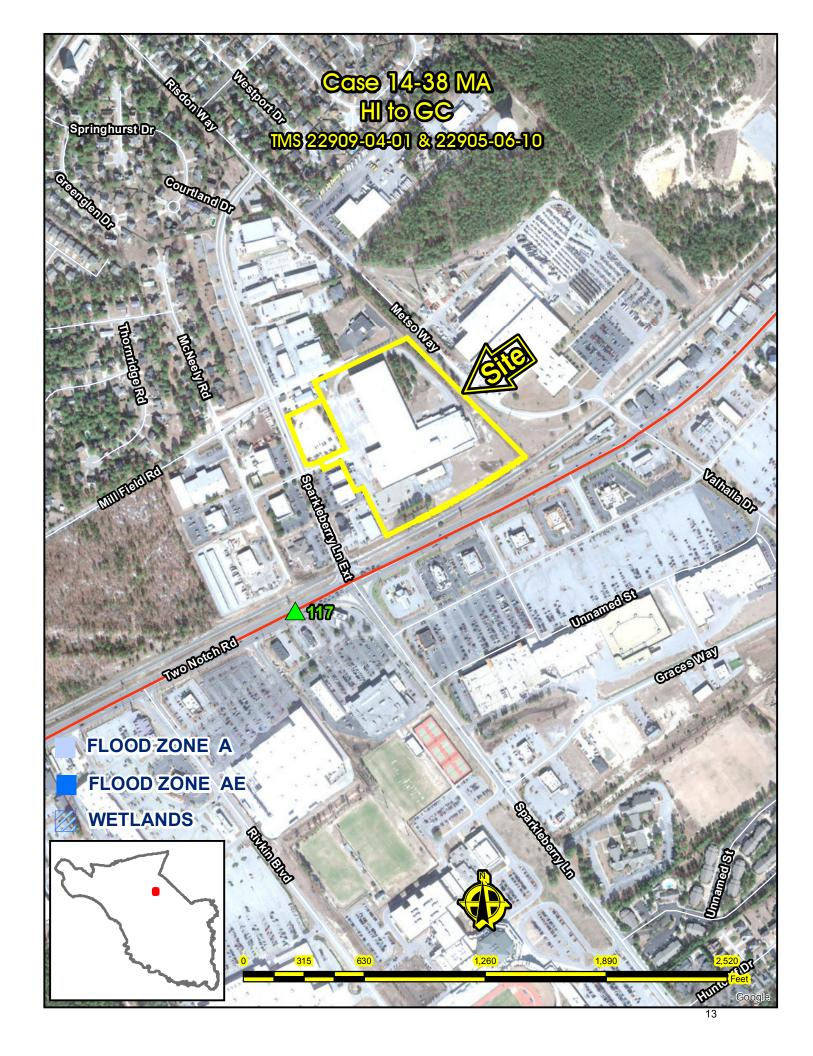
Staff believes that the proposed rezoning would be consistent with the recommended intent of the Comprehensive Plan for commercial as outlined in the Suburban Priority Investment Area Land Use designation.

For these reasons, staff recommends **Approval** of this map amendment.

Zoning Public Hearing Date

December 16, 2014,





CASE 14-38 MA From HI to GC

R22909-04-01 & R22905-06-10 1105 & 1117 Sparkleberry Lane Ext





The zoning change from HI (Heavy Industrial) to GC (General Commercial) would permit the introduction of the following uses which were not allowed previously in the original zoning

USE TYPES	29
Common Area Recreation and Service	Ь
Facilities	
Continued Care Retirement	SR
Communities	
Dormitories	SE
Multi-Family, Not Otherwise Listed	Ь
Single-Family, Zero Lot Line,	SR
Common	
Fraternity and Sorority Houses	Ь
Group Homes (10 or More)	SE
Rooming and Boarding Houses	Ь
Special Congregate Facilities	SE
Home Occupations	SR
Swimming Pools	SR
Yard Sales	SR
Amusement or Water Parks,	SR
Fairgrounds	
Amusement Arcades	Ь
Athletic Fields	Ь
Batting Cages	SR
Billiard Parlors	Д
Bowling Centers	Ь
Clubs or Lodges (Ord No.054-08HR;	Ф
9-16-08)	

Country Clubs with Golf Courses	SR
Dance Studios and Schools	Ь
Golf Courses	SR
Golf Courses, Miniature	Ь
Golf Driving Ranges (Freestanding)	SR
Marinas and Boat Ramps	Ь
Martial Arts Instructional Schools	Ь
Physical Fitness Centers	Ь
Skating Rinks	Ь
Swim and Tennis Clubs	Ь
Swimming Pools	SR
Ambulance Services, Transport	Ь
Animal Shelters	SR
Auditoriums, Coliseums, Stadiums	Ь
Colleges and Universities	Ь
Community Food Services	Ь
Courts	Д
Day Care, Adult, Home Occupation (5	SR
or	
Fewer) (Ord. 008-09HR; 2-17-09)	
Day Care Centers, Adult (Ord. 008-09HR: 2-17-09)	SR
Day Care, Child, Family Day Care,	SR
Home Occupation (5 or Fewer) (Ord	
No. 054-08HR; 9-16-08; (Ord. 008-	
09HR; 2-17-09)	
Day Care, Child, Licensed Center	SR
(Ord. 008-09HR; 2-17-09)	

Government Offices	Ь
Hospitals	Ь
Individual and Family Services, Not Otherwise Listed	Ь
Libraries	Ь
Museums and Galleries	Ь
Nursing and Convalescent Homes	Ь
Postal Service Processing & Distribution	Д
Schools, Administrative Facilities	Ь
Schools, Business, Computer and Management Training	Ь
Schools, Fine Arts Instruction	Ь
Schools, Junior Colleges	Ь
Schools, Including Public and Private,	Ь
Having a Curriculum Similar to	
Those Given in Public Schools)	
Schools, Technical and Trade (Except Truck Driving)	Д
Zoos and Botanical Gardens	SR
Accounting, Tax Preparation,	Ь
Bookeeping, and Payroll Services	
Advertising, Public Relations, and	Ь
Related Agencies	
Banks, Finance, and Insurance Offices	Ь
Barber Shops, Beauty Salons, and	۵
Related Jei Vices	

Bed and Breakfast Homes/Inns (Ord. 020-10HR; 5-4-10)	SR
Body Piercing Facilities	SR
Clothing Alterations/Repairs; Footwear	d
Repairs :	۵
Employment Services	Ь
Engineering, Architectural, and	Ь
Related	
Services	
Exterminating and Pest Control	Ь
Services	
Funeral Homes and Services	Ь
Hotels and Motels	Ь
Kennels	SR
Landscape and Horticultural Services	d
Laundromats, Coin Operated	Р
Legal Services (Law Offices, Etc.)	Р
Locksmith Shops	Ъ
Management, Scientific, and Technical	Ь
Consulting Services	
Massage Therapists	Ь
Medical/Health Care Offices	Ь
Medical, Dental, or Related	Ь
Laboratories	
Motion Picture Production/Sound	Д
Kecording	
Office Administrative and Support	Р

Pet Care Services (Excluding	۵
Veterinary	
Offices and Kennels)	
Photography Studios	Д
Picture Framing Shops	Ь
Professional, Scientific, and Technical	Ь
Services, Not Otherwise Listed	
Real Estate and Leasing Offices	Ь
Repair and Maintenance Services,	Ь
Home and Garden Equipment	
Repair and Maintenance Services,	Ь
Personal and Household Goods	
Repair and Maintenance Services,	Ь
Television, Radio, or Other Consumer	
Electronics	
Security and Related Services	۵
Tanning Salons	Ъ
Tattoo Facilities (Ord 010-07HR; 2-20-	۵
07) and (Ord No. 054-08HR; 9-16-08)	
Taxidermists	Д
Theaters, Live Performances	Ь
Theaters, Motion Picture, Other Than	۵
Drive-Ins	
Theaters, Motion Picture, Drive-Ins	SE
Travel Agencies (without Tour Buses	۵
or Utner Venicies)	
Traveler Accommodations, Not	Д

Otherwise Listed	
Veterinary Services (Non-Livestock,	Ь
May Include Totally Enclosed Kennels	
Operated in Connection with	
Veterinary Services)	
Watch and Jewelry Repair Shops	Ь
Weight Reducing Centers	Ь
Antique Stores (See Also Used	Ь
Merchandise Shops and Pawn Shops)	
Appliance Stores	Ь
Art Dealers	Ь
Arts and Crafts Supply Stores	Ь
Auction Houses	Ь
Automotive Parts and Accessories	Ь
Stores	
Bakeries, Retail	Ь
Bars and Other Drinking Places	SR
Bicycle Sales and Repair	Ь
Boat and RV Dealers, New and Used	Ь
Book, Periodical, and Music Stores	Ь
Camera and Photographic Sales and	Д
Service	
Candle Shops	Ь
Candy Stores (Confectionery, Nuts,	Ь
Etc.)	
Caterers, No On Site Consumption	Ь
Clothing, Shoe, and Accessories	Д
Stores	

Coin, Stamp, or Similar Collectibles	Ь
Shops	
Computer and Software Stores	Ь
Cosmetics, Beauty Supplies, and	Ь
Perfume Stores	
Department, Variety or General	Ь
Mercharidise Stores	
Direct Selling Establishments, Not	Д
Discontinuo Discontinuo del Control Discontinuo del Co	٥
Drugstores, Pharmacies, With Drive- Thru	ጉ
Drugstores, Pharmacies, without	d
Drive- Thru	
Fabric and Piece Goods Stores	Ь
Flea Markets, Indoor	d
Flea Markets, Outdoor	Ь
Floor Covering Stores	Ь
Florists	d
Food Service Contractors	Ь
Food Stores, Specialty, Not Otherwise Listed	Ь
Formal Wear and Costume Rental	Ь
Fruit and Vegetable Markets	Ь
Furniture and Home Furnishings	Ь
Garden Centers, Farm Supplies, or	Ь
Retail Nurseries	
Gift, Novelty, Souvenir, or Card Shops	Ь

Grocery/Food Stores (Not Including Convenience Stores)	Ь
Hardware Stores	Р
Health and Personal Care Stores, Not	Ь
Hobby, Toy, and Game Stores	Ь
Home Centers	Ь
Home Furnishing Stores, Not Otherwise Listed	Ь
Jewelry, Luggage, and Leather Goods (May Include Repair)	Ь
Liquor Stores	Ь
Manufactured Home Sales	SR
Meat Markets	Ь
Miscellaneous Retail Sales – Where	Ь
Not Listed Elsewhere, and where All Sales and Services are Conducted	
Motor Vehicle Sales – Car and Truck –	Ь
New and Used	
Motorcycle Dealers, New and Used	Ь
Musical Instrument and Supplies	Ь
Stores (May Include Instrument	
News Dealers and Newsstands	Ь
Office Supplies and Stationery Stores	Ь

Optical Goods Stores	Ь
Outdoor Power Equipment Stores	Ь
Paint, Wallpaper, and Window Treatment Sales	Д
Pawnshops	Ь
Pet and Pet Supplies Stores	Д
Record, Video Tape, and Disc Stores	Ъ
Restaurants, Cafeterias	Ь
Restaurants, Full Service (Dine-In	Ь
Only)	
Restaurants, Limited Service	Ь
(Delivery, Carry Out)	
Restaurants, Limited Service (Drive-	Ь
Thru)	
Restaurants, Snack and Nonalcoholic	Ь
Beverage Stores	
Service Stations, Gasoline	Ь
Sporting Goods Stores	Ь
Television, Radio or Electronic Sales	Ь
Tire Sales	Ь
Tobacco Stores	Ь
Used Merchandise Stores	Ь
Video Tape and Disc Rental	Ь
Warehouse Clubs and Superstores	Ь
Paper and Paper Products	Ь
Buildings, High Rise, 4 or 5 Stories	SR
Buildings, High Rise, 6 or More Stories	SE



Richland County Planning & Development Services Department

Map Amendment Staff Report

PC MEETING DATE: December 1, 2014

RC PROJECT: 14-39 MA APPLICANT: Toby Ward

LOCATION: 1335 Elm Abode Terrace

TAX MAP NUMBER: R07308-05-08

ACREAGE: 3.92
EXISTING ZONING: RS-LD
PROPOSED ZONING: PDD

PC SIGN POSTING: November 14, 2014

Staff Recommendation

Disapproval

Background

Zoning History

The original zoning as adopted September 7, 1977 was Residential Single-family Low Density District (RS-1). With the adoption of the 2005 Land Development Code the RS-1 District was designated Residential Single-Family Low Density District (RS-LD).

Zoning District Summary

The Planned Development (PDD) District is intended to allow flexibility in development that will result in improved design, character, and quality of new mixed-use developments, and that will preserve natural and scenic features of open spaces. Planned Development Districts must involve innovation in site planning for residential, commercial, institutional, and/or industrial developments within the district. Such developments must be in accordance with the comprehensive plan for the county, and in doing so, may provide for variations from the regulations of the county's zoning districts concerning use, setbacks, lot size, density, bulk, and other such requirements.

Direction	Existing Zoning	Use
North:	RS-LD/RS-LD	Undeveloped/Residence
South:	GC	Church
East:	RS-LD/RS-LD	Residence/Residence
West:	RS-LD/GC	Residence /Law Office

Discussion

Parcel/Area Characteristics

The site is located at 1335 Elm Abode Terrace. The parcel has three hundred and fifty seven (357) feet of frontage along Elm Abode Terrace and three hundred and forty (340) feet of frontage along Thor Drive. The parcel has a little slope and scattered residential vegetation. The parcel contains a large two story residence. Both Elm Abode Terrace and Thor Drive are two lane collector roads, without sidewalks or streetlamps along this section. The immediate area is primarily characterized by residential uses with the institutional use (church) south of the site and a law office located to the west. Otherwise, parcels north and east of the subject parcel are zoned as single family residential properties and utilized as such.

The Planned Development District proposes the following lot requirements:

Minimum Area- 3.92 Acres (No subdivision without Planning Commission approval)

Minimum front setback- not specified per development plan

Minimum side setback- not specified per development plan

Minimum rear setback- not specified per development plan

Maximum Height- no structure may be erected that is higher than the Elm Abode mansion.

The allowed uses defined in the proposed PDD are:

- 1. <u>Residential use</u> The property shall be used as a residence for a single family and any other uses permitted in an "RS-LD Residential, Single-Family Low Density District".
- 2. <u>Home occupation</u> The property may be used for commercial business activity conducted entirely within the dwelling or an accessory building which is incidental and secondary to the use of the dwelling purposes and which does not change the character thereof, and in connection with which there is no outside display or storage. Such home occupation shall not employ more than two (2) persons who are not members of the family.
- 3. **Event** The property may be used as a commercial event venue which shall be defined as any use of the property by a gathering of people for a specific planned purpose for which a fee is charged for the use of the property. Any use of the site by more than 50 guests, whether for payment or not, shall be an event. There may be only 10 weekday events during any calendar month, and there may be only 10 weeknight (after 6 pm) events per month; there may be only 4 weekend day events per month, and there may be only 2 weekend night (after 6 pm) events per month. Any event shall conclude by 12 a.m.
- 4. <u>Vacation rental</u> The property may be used for vacation rental which shall be defined as renting the property for a fee to one or more persons who shall occupy all or part of the property for a specific interval of time not to exceed one month. Vacation rentals shall be limited to 3 per month, and no event may take place during a vacation rental, except weddings, bridal showers, and certain retreats accompanied by overnight stays.
- 5. <u>Bed & Breakfast</u> The property may be used as a Bed and Breakfast which shall be defined as renting individual bedrooms in Elm Abode Mansion for a fee which may include the provision of a breakfast to guests staying at Elm Abode Mansion. The maximum number of guest rooms shall be limited to the number of bedrooms in the Elm Abode mansion as of October 28, 2014.

The current Richland County noise ordinance Section 18-3 "Noise" applicable to residential uses shall apply to the site and all uses on the site. Also, the following restrictions shall apply:

- 1. All music shall be inside, except for soft music associated with outdoor activities such as a wedding ceremony;
- 2. All music shall be turned down by 11 pm;
- 3. No subwoofers shall be used on the site; and No music shall be located so as to project outside.

Public Services

The subject parcel is within the boundaries of School District One. H.B. Rhame Elementary School and Saint Andrews Middle School are located .2 miles to the southwest of the subject parcel.

The Saint Andrews fire station (number 6) is located .9 miles northwest of the subject parcel on Briargate Circle. There are no fire hydrants located along Elm Abode Terrace or Thor Drive. Water and sewer service would be provided by the City of Columbia.

Plans & Policies

The <u>2009 Richland County Comprehensive Plan "Future Land Use Map"</u> designates this area as **Priority Investment Area** in the **Beltway Planning Area**.

<u>Objective</u>: Commercial/Office activities should be located along arterial roads, traffic junctions, or areas where existing commercial and office uses are located.

<u>Compliance</u>: The proposed zoning is located near existing commercial uses.

Traffic Characteristics

No traffic count stations are located on Elm Abode Terrace. The closest count stations are on Broad River Road and Bush River Road. The 2012 SCDOT traffic count (Station # 183) located south of the subject parcel on Broad River Road identifies 26,500 Average Daily Trips (ADT's). Broad River Road is classified as a five lane undivided Principal Arterial, maintained by SCDOT with a design capacity of 33,600 ADT's. Broad River Road is currently operating at Level of Service (LOS) "C".

The 2012 SCDOT traffic count (Station # 469) located west of the subject parcel on Bush River Road identifies 31,300 Average Daily Trips (ADT's). Bush River Road is classified as a five lane undivided Minor Arterial, maintained by SCDOT with a design capacity of 24,800 ADT's. Bush River Road is currently operating at Level of Service (LOS) "E".

Currently, construction is underway to rebuild the River Drive Bridge, crossing the Broad River, along with the east and west approaches to the bridge and associated improvement to all intersections within that construction zone. Otherwise, there are no planned or programmed improvements for this area, either from SCDOT or as part of the County's Transportation Penny Program.

Conclusion

The proposed request is in compliance with the recommendations of the Comprehensive Plan, as it is located near commercial and office uses however, the PDD contains language that staff

has deemed unenforceable by Richland County as it pertains to number and frequency of events and types of events specifically;

1. Event

- a. Any use of the site by more than 50 guests, whether for payment or not, shall be an event.
- b. There may be only 10 weekday events during any calendar month.
- c. There may be only 10 weeknight (after 6 pm) events per month.
- d. There may be only 4 weekend day events per month.
- e. There may be only 2 weekend night (after 6 pm) events per month.
- f. Any event shall conclude by 12 a.m.

2. Vacation rental

- a. Vacation rentals shall be limited to 3 per month
- b. No event may take place during a vacation rental, except weddings, bridal showers, and certain retreats accompanied by overnight stays.

3. Bed & Breakfast

a. The maximum number of guest rooms shall be limited to the number of bedrooms in the Elm Abode mansion as of October 28, 2014 (which have not been established in the PDD).

In addition, noise regulations outside of the purview of Section 18-3 are subjective specifically;

1. Noise

- a. All music shall be inside, except for soft music associated with outdoor activities such as a wedding ceremony;
- b. All music shall be turned down by 11 pm.
- c. No subwoofers shall be used on the site.
- d. No music shall be located so as to project outside.

Also under the RS-LD zoning district any uses should be clearly established as per Section 26-102 (C) does not require uses in a PDD to be established by Special Exception or by Special Requirements as the safeguards and conditions normally imposed upon special exception uses will substantially be met by the site plan and development controls of the proposed planned development.

Staff also has identified that additional signage regulation outside of Section 26-181 would be difficult to enforce specifically;

1. Signage

a. No sign may be lit unless an event is planned that day.

Staff has also noted that the required 10% open space designation has not been clearly identified on the master plan nor have general details as outlined by the PDD Development Checklist been provided such as;

- 1. Boundary of the subject property, identified by a heavy line; including a legal description, total acreage and location map.
- 2. A statement which identifies the relationship of the proposed PDD to the general character of the area and the uses to be included in the proposed PPD. A breakdown of specific densities proposed for the PDD shall be included.

- 3. Separate location map (to scale) showing the boundary lines of adjacent land and existing zoning of the area proposed to be developed as well as the adjacent land.
- 4. Calculate the acreage, square footage, type, and mix of land uses, including the total number of residential units, residential densities, and non-residential intensities within each development area or the total number, type and mix of land uses for the entire PDD Master Plan.
- 5. A map depicting existing natural features of the site, including the existing tree canopy, topography (with contour intervals no greater than 2 foot intervals), and streams, ponds, or other wetland areas(as defined by the National Wetlands Inventory map).
- 6. Identify the location of proposed open space and tree-save areas.
- 7. A site analysis and Inventory shall be submitted that addresses the following:
 - a. Adjacent Land uses;
 - b. Surface water and drainage;
 - c. Natural vegetation;
 - d. Site contours:
 - e. Existing public facilities;
 - f. Adequacy of existing utilities;
 - g. Soil types and regional geology
- 8. Identify the general location of all public facility sites, parks, fire, police, EMS, storm water, and schools.
- 9. Include an inset map at a scale of not less than one inch to one mile, showing the property in relation to surrounding roads, subdivisions or major landmarks.
- 10. Include a north arrow.
- 11. Identify guarantees and arrangements for the perpetual maintenance of open space that meet the following requirements and must be approved by the planning department. Any conveyance to a homeowner's association shall be subject to appropriately recorded and filed restrictive covenants and easements. The covenants and easements shall prohibit future development of the open space for other than open space and recreation purposes and shall provide for continued maintenance of the open space and recreation facilities.
- 12. Please list any community meeting(s) pertaining to the project. Please provide, times, locations, and dates.

While the requested zoning would provide a transition between the established residential subdivisions to the east and the nonresidential uses along the commercial corridor of Broad River Road to the west, the development district regulations outlined in the proposed PDD would be problematic in regards to enforcement and compliance.

For these reasons, staff recommends **Disapproval** of this map amendment.

Zoning Public Hearing Date

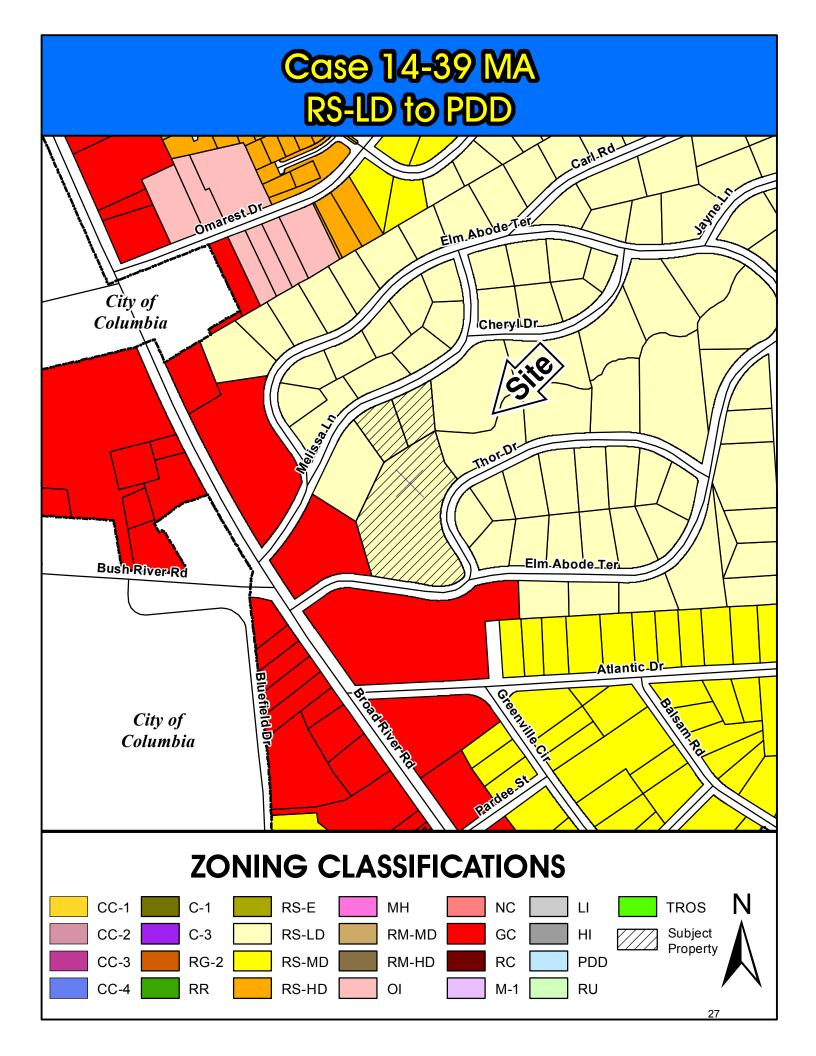
December 16, 2014.

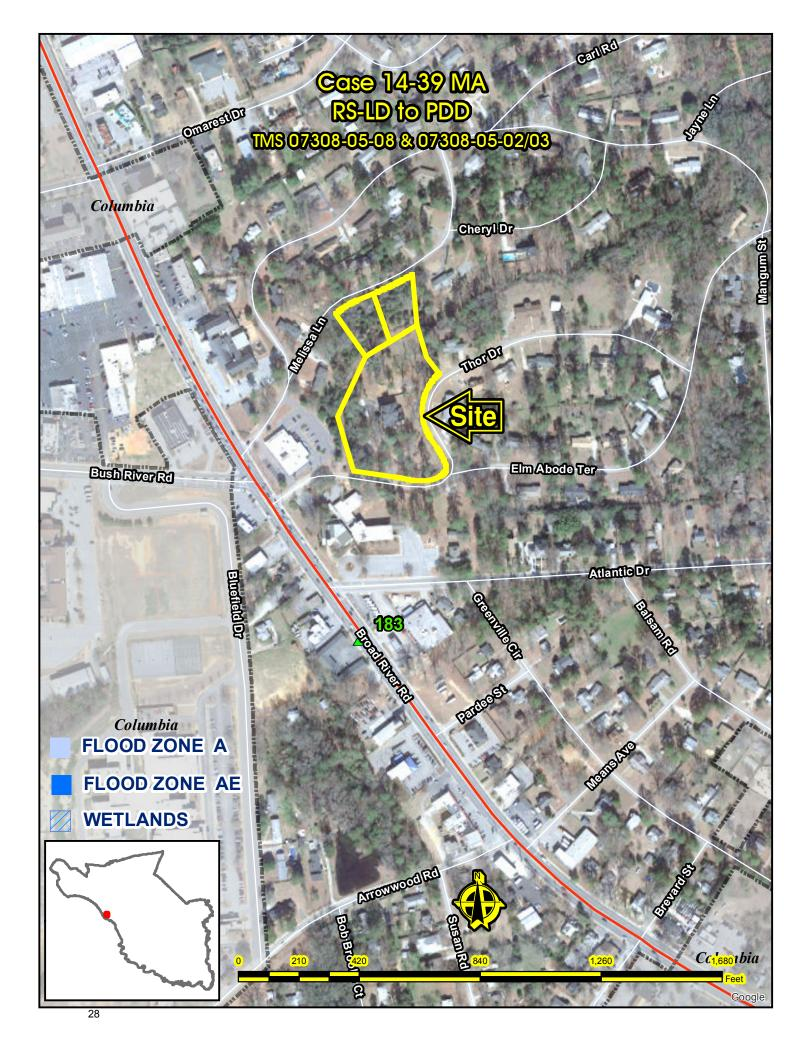
Proposed PDD Conditions

*Note- If the PDD is approved the following conditions are strongly recommended.

- a) The Elm Abode Mansion/Aiken Residence (Elm Abode Mansion PDD) dated October 27, 2014 and revised November 19th, 2014 shall adhere to the Richland County Land Development Code as amended through 7-15-14.
- b) Proposed changes to the approved Master Plan shall be subject to the requirements of Section 26-59 (j) of the Richland County Land Development Code.

- c) Richland County shall not be responsible for the enforcement of any deed restrictions imposed by the applicant, the developer, or their successors in interest.
- d) Removal of development district regulations that would be difficult for the County to enforce.
- e) All the conditions described herein shall apply to the applicant, the developer and/or their successors in interest.
- f) No further subdivision of parcels R07308-05-02, R07308-05-03 and R07308-05-08 will be permitted as outlined in The Elm Abode Mansion/Aiken Residence (Elm Abode Mansion PDD) dated October 27, 2014 and revised November 19th, 2014.







CASE 14-39 MA From RS-LD to PDD

TMS# R07308-05-02, 03 & 08

1335 Elm Abode Terrace







Richland County Planning & Development Services Department

Map Amendment Staff Report

PC MEETING DATE: December 1, 2014

RC PROJECT: 14-40 MA APPLICANT: Carl Parrott

LOCATION: 908 North Brickyard Rd

TAX MAP NUMBER: R20100-02-26
ACREAGE: 3.5 Acres
EXISTING ZONING: RS-LD
PROPOSED ZONING: OI

PC SIGN POSTING: November 14, 2014

Staff Recommendation

Disapproval

Background

Zoning History

The original zoning as adopted September 7, 1977 was Residential Single-family Low Density District (RS-1). With the adoption of the 2005 Land Development Code the RS-1 District was designated Residential Single-Family Low Density District (RS-LD).

A Special Exception for a Place of Worship was granted on March 3, 2010 for the subject property under Case Number 09-27MA

Zoning History for the General Area

A parcel west of the site was rezoned from RU to Residential Single-Family Medium Density District (RS-MD) in 2004 under ordinance number 010-04HR (case number 04-23MA).

Zoning District Summary

The Office and Institutional District (OI) is intended to accommodate office, institutional, and certain types of residential uses in an area whose characteristics are neither general commercial nor exclusively residential in nature. Certain related structures and uses required to serve the needs of the area are permitted outright or are permitted as special exceptions subject to restrictions and requirements.

No minimum lot area, except as determined by DHEC.

Direction	Existing Zoning	Use
North:	RS-LD	Residence/undeveloped
South:	RS-LD	Residence
East:	RS-LD	Residence
West:	RS-LD	Residence

Discussion

Parcel/Area Characteristics

The parcel has frontage along North Brickyard Road, has little slope, contains a place of worship and a single-family residential structure to the rear. North Brickyard Road is a two lane collector road, without sidewalks or streetlamps along this section. The immediate area is primarily characterized by residential uses with single-family residential subdivisions west and east.

Public Services

The subject parcel is within the boundaries of School District Two. Killian Elementary School is located .8 miles to the northwest of the subject parcel on Clemson Road.

The Killian fire station (number 27) is located 1.5 miles northwest of the subject parcel on Farrow Road. There are no fire hydrants located along this section of North Brickyard Road. Water is provided by the City of Columbia.

Plans & Policies

The <u>2009 Richland County Comprehensive Plan "Future Land Use Map"</u> designates this area as **Suburban** in the **North East Planning Area**.

<u>Objective</u>: "Commercial/Office activities should be located at traffic junctions or areas where existing commercial and office uses are located. These uses should not encroach on established residential areas."

<u>Non-Compliance</u>: The site is not located at a traffic junction, nor is it located near commercial or office uses.

Proposed 2014 Comprehensive Plan

The draft 2014 Richland County Comprehensive Plan, "PUTTING THE PIECES IN PLACE", designates this area as **Neighborhood Low Density**.

The proposed change also would not be appropriate when applying the proposed draft 2014 Richland County Comprehensive Plan recommendations. The Neighborhood Medium Density Future Land Use designation notes that nonresidential uses should be focused at primary arterial intersections, preferably within Neighborhood and Community Activity Centers, and should be designated to be easily accessible to surrounding neighborhoods via multiple transportation modes. Although the 2014 draft Comprehensive Plan has not been adopted, staff feels it is important to consider the draft plan's recommendations where they may impact current decisions, given the amount of public input and long-range visioning that has recently occurred.

Traffic Characteristics

The 2013 SCDOT traffic count (Station # 445) located east of the subject parcel on North Brickyard Road identifies 11,600 Average Daily Trips (ADT's). North Brickyard Road is classified as a two lane collector, maintained by SCDOT with a design capacity of 8,600 ADT's. North Brickyard Road is currently operating at Level of Service (LOS) "F".

There are no planned or programmed improvements to North Brickyard Road, either through SCDOT or the County Penny Tax Program.

Conclusion

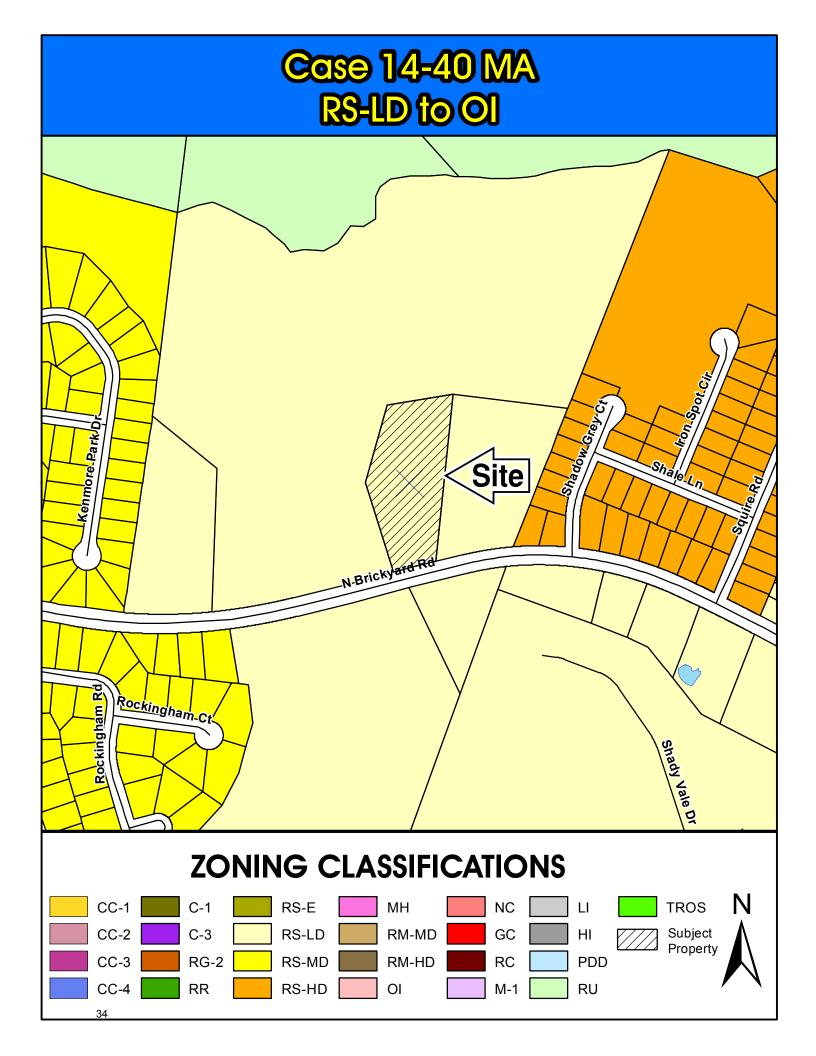
The subject property is surrounded on all four sides by residential development and residential zoning districts. North Brickyard Road is a ditch-to-ditch-designed, residential collector road intended to serve the needs of residential development. Although the site contains a place of worship, which is non-residential in nature, places of worship are allowed with Special Requirements and by Special Exception in residential districts, as they provide services for the community, similar to schools, parks and libraries.

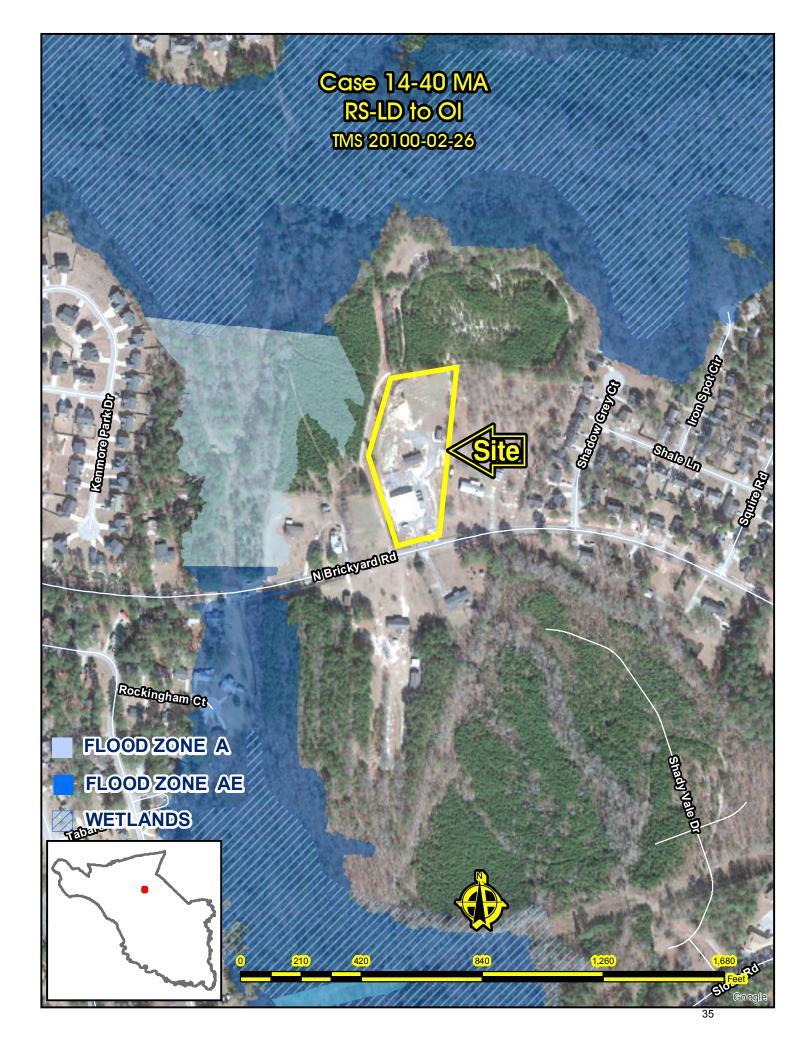
Staff is of the opinion, that were the site to be rezoned, doing so would set a precedent for additional rezoning applications nearby and could serve to the detriment of the established residential nature of this community by allowing for more non-residential uses in proximity. Furthermore, the proposed request is not in compliance with the recommendations of the Comprehensive Plan, as it is not located near commercial and office uses or a traffic junction.

For these reasons, staff recommends **Disapproval** of this map amendment.

Zoning Public Hearing Date

December 16, 2014.





CASE 14-40 MA From RS-LD to OI

TMS# R20100-02-26

908 North Brickyard Rd





USE TYPES	<u></u>
Continued Care Retirement Communities	SR
Dormitories	SE
Multi-Family, Not Otherwise Listed	۵
Single-Family, Zero Lot Line, Common	SR
Fraternity and Sorority Houses	۵
Group Homes (10 or More)	SE
Rooming and Boarding Houses	SE
Special Congregate Facilities	SE
Bowling Centers	
Clubs or Lodges (Ord No.054-08HR; 9-16-08)	Ь
Dance Studios and Schools	Ь
Martial Arts Instructional Schools	Д
Physical Fitness Centers	Ь
Ambulance Services, Transport	Ь
Auditoriums, Coliseums, Stadiums	Ь
Cemeteries, Mausoleums (Ord. 069-10HR)	SR
Colleges and Universities	Ь
Community Food Services	Ь
Courts	Ь
Day Care Centers, Adult (Ord. 008-09HR; 2-17-09)	SR
Day Care, Child, Licensed Center (Ord. 008-09HR; 2-17-09)	SR
Government Offices	Д
Hospitals	Ь

Individual and Family Services, Not	rvices, Not	Д
Otherwise Listed		
Museums and Galleries		Ь
Nursing and Convalescent Homes	nt Homes	Ь
Orphanages		Ь
Post Offices		Ь
Schools, Administrative Facilities	acilities	Ь
Schools, Business, Computer and	uter and Management Training	Ь
Schools, Fine Arts Instruction	ction	Ь
Schools, Junior Colleges		Ь
Schools, Technical and Trade (ExceptTruck Driving)	rade (ExceptTruck Driving)	Ь
Zoos and Botanical Gardens	ens	SE
Accounting, Tax Preparation, Bo	tion, Bookeeping, and Payroll	Ь
Services		
Advertising, Public Relations, and	ons, and Related Agencies	Ь
Automatic Teller Machines	nes	Ь
Automobile Parking (Commercial)	ommercial)	Ь
Banks, Finance, and Insurance Offices	rance Offices	Ь
Barber Shops, Beauty Salons, and Related Services	lons, and Related Services	Ь
Bed and Breakfast Homes/Inns (Ord. 020-10HR; 5-4-10)	s/Inns (Ord. 020-10HR; 5-4-10)	SR
Computer Systems Design and Related Services	In and Related Services	Ь
Clothing Alterations/Repairs; Footwear Repairs	airs; Footwear Repairs	Ь
Construction, Building, General Contracting, without	eneral Contracting, without	Ь
Outside Storage		
Construction, Special Trades, without Outside Storage	ides, without Outside Storage	Р
Employment Services		Ь

Engineering, Architectural, and Related Services	Ь
Funeral Homes and Services	Ь
Kennels	SR
Laundry and Dry Cleaning Services, Non- Coin Operated	Ь
Legal Services (Law Offices, Etc.)	Ь
Management, Scientific, and Technical Consulting Services	Ь
Massage Therapists	Ь
Medical/Health Care Offices	Ь
Medical, Dental, or Related Laboratories	Ь
Office Administrative and Support Services, Not Otherwise	Ь
Listed	
Packaging and Labeling Services	d
Pet Care Services (Excluding Veterinary Offices and	d
Kennels)	
Photocopying and Duplicating Services	Ь
Photofinishing Laboratories	Р
Photography Studios	d
Picture Framing Shops	Ь
Professional, Scientific, and Technical Services, Not	Ь
Otherwise Listed	
Real Estate and Leasing Offices	Ь
Research and Development Services	SR
Travel Agencies (without Tour Buses or Other Vehicles)	Ь
Watch and Jewelry Repair Shops	d
Weight Reducing Centers	d
Antique Stores (See Also Used Merchandise Shops and	Ь
rawii Silobs) Art Dealers	Д
	-

Bars and Other Drinking Places	SE
Book, Periodical, and Music Stores	Ь
Caterers, No On Site Consumption	Ь
Drugstores, Pharmacies, with Drive-Thru	Ь
Drugstores, Pharmacies, without Drive- Thru	Ь
Office Supplies and Stationery Stores	Ь
Optical Goods Stores	Ь
Restaurants, Cafeterias	Ь
Restaurants, Full Service (Dine-In Only)	Ь
Restaurants, Limited Service (Delivery, Carry Out)	Ь
Restaurants, Snack and Nonalcoholic Beverage Stores	Ь
Courier Services, Substations	Ь
Radio and Television Broadcasting Facilities (Except	Ь
Towers)	
Radio, Television, and Other Similar Transmitting Towers	SE
Utility Company Offices	Ь
Buildings, High Rise, 4 or 5 Stories	SR
Buildings, High Rise, 6 or More Stories	SE
	1

STATE OF SOUTH CAROLINA COUNTY COUNCIL FOR RICHLAND COUNTY ORDINANCE NO. ____-15HR

AN ORDINANCE AMENDING THE RICHLAND COUNTY CODE OF ORDINANCES; CHAPTER 26, LAND DEVELOPMENT; ARTICLE VII, GENERAL DEVELOPMENT, SITE, AND PERFORMANCE STANDARDS; SECTION 26-173, OFF-STREET PARKING STANDARDS; SUBSECTION (F), PARKING OF RECREATIONAL VEHICLES, BOATS, AND TRAVEL TRAILERS; SO AS TO ADD UTILITY TRAILERS.

Pursuant to the authority granted by the Constitution and the General Assembly of the State of South Carolina, BE IT ENACTED BY THE RICHLAND COUNTY COUNCIL:

<u>SECTION I.</u> The Richland County Code of Ordinances, Chapter 26, Land Development; Article VII, General Development, Site, and Performance Standards; Section 26-173, Off-Street Parking Standards; Subsection (f), Parking of Recreational Vehicles, Boats, and Travel Trailers; is hereby amended to read as follows:

- (f) *Parking of recreational vehicles, boats, and travel and utility trailers.*
 - (1) Travel or camping vehicles: Not more than one (1) travel or camping vehicle, per family living on the premises, shall be permitted to be parked on a lot in any residential zone. The vehicle shall not be parked in the required front or side yard nor shall any such vehicle be parked or stored in front of the principal structure on a residentially zoned lot. The vehicle shall not be occupied temporarily or permanently while it is parked or stored, except in an authorized recreational vehicle park.
 - (2) Boats, or travel <u>or utility</u> trailers: No boat, or travel <u>or utility</u> trailer, shall be stored in any required front or side yard of any residentially zoned property nor shall any boat, or travel <u>or utility</u> trailer, be stored or parked in front of a principal structure on a residentially zoned lot.

<u>SECTION II.</u> <u>Severability.</u> If any section, subsection, or clause of this ordinance shall be deemed to be unconstitutional or otherwise invalid, the validity of the remaining sections, subsections, and clauses shall not be affected thereby.

<u>SECTION III.</u> <u>Conflicting Ordinances Repealed</u>. All ordinances or parts of ordinances in conflict with the provisions of this ordinance are hereby repealed.

SECTION IV.	Effective Date.	This ordinan	ce shall	be enforced	from and after	, 2015.
				RICHLANI	COUNTY C	OUNCIL

BY:		
	Norman Jackson, Chair	

ATTEST THIS THE DAY
OF, 2015
Michelle Onley Clerk of Council
RICHLAND COUNTY ATTORNEY'S OFFICE
Approved As To LEGAL Form Only No Opinion Rendered As To Content

Public Hearing: First Reading: December 16, 2014 (tentative) December 16, 2014 (tentative)

Second Reading: Third Reading:

STATE OF SOUTH CAROLINA COUNTY COUNCIL FOR RICHLAND COUNTY ORDINANCE NO. –15HR

AN ORDINANCE UPDATING THE 2009 COMPREHENSIVE PLAN THROUGH THE ADOPTION OF A NEW PLAN FOR THE COUNTY OF RICHLAND, PURSUANT TO THE STATE OF SOUTH CAROLINA COMPREHENSIVE PLANNING ENABLING ACT OF 1994.

WHEREAS, the 1994 State of South Carolina Comprehensive Planning Enabling Act (Section 6-29-310, et seq., of the Code of Laws of South Carolina 1976, as amended) requires the development and adoption of a local Comprehensive Plan designed to promote public health, safety, morals, convenience, prosperity, or the general welfare as well as the efficiency and economy of the County; and

WHEREAS, on May 3, 1999, Richland County Council adopted the "Imagine Richland 2020 Comprehensive Plan" pursuant to S.C. Code Section 6-29- 310, et al. (Ordinance No. 013-99HR); and

WHEREAS, the Imagine Richland 2020 Comprehensive Plan was amended on December 20, 2005 by the incorporation of the "Southeast Richland Neighborhood Master Plan" (dated November 3, 2005) into the Lower Richland Area Plan (Ordinance No. 104–05HR); and

WHEREAS, the Imagine Richland 2020 Comprehensive Plan was amended on October 3, 2006 by the incorporation of the "Broad River Neighborhoods Master Plan", dated July 6, 2006, into the I-20 Interbeltway Subarea Plan (Ordinance No. 094-06HR); and

WHEREAS, the Imagine Richland 2020 Comprehensive Plan was amended on June 19, 2007 by the incorporation of "The Renaissance Plan for the Decker Boulevard/Woodfield Park Area" (dated March 12, 2007) into the I-20 Corridor Sub-area Plan (Ordinance No. 055-07HR); and

WHEREAS, the Imagine Richland 2020 Comprehensive Plan was amended on February 17, 2009 by the incorporation of "The Candlewood Neighborhood Master Plan" (dated December 1, 2008) into the Northeast Area Plan (Ordinance No. 007-09HR); and

WHEREAS, on December 15, 2009, Richland County Council adopted the "2009 Comprehensive Plan" pursuant to S.C. Code Section 6-29-310, et al., with the above referenced Neighborhood Master Plans included in such Plan (Ordinance No. 076-09HR); and

WHEREAS, the 2009 Comprehensive Plan was amended on January 19, 2010 by the incorporation of the "Trenholm Acres/Newcastle Neighborhood Master Plan", dated July 2008 (Ordinance No. 003-10HR); and by the incorporation of the "Crane Creek Neighborhood Master Plan", dated May 2009 (Ordinance No. 004-10HR); and

WHEREAS, the 2009 Comprehensive Plan was amended on December 14, 2010 by the incorporation of the "Broad River Road Corridor and Community Master Plan", dated August 2010 (Ordinance No. 081-10HR); and

WHEREAS, the 2009 Comprehensive Plan was amended on March 18, 2014 by the incorporation of the "Spring Hill Strategic Community Master Plan", dated December 2013 (Ordinance No. 008-14HR); and by the incorporation of the "Lower Richland Strategic Community Master Plan", dated December 2013 (Ordinance No. 009-14HR); and

WHEREAS, the Comprehensive Plan must be comprised of certain defined elements, including, but not limited to: (1) a population element, (2) an economic development element, (3) a natural resources element, (4) a cultural resources element, (5) a community facilities element, (6) a housing element, (7) a land use element, (8) a transportation element, and (9) a priority investment element; and

WHEREAS, pursuant to Section 6-29-510 (E), the comprehensive plan, including all elements of it, must be updated at least every ten years; and

WHEREAS, Richland County's Planning and Development Services Department hired a qualified and reputable consultant to assist with the updating process, and took numerous steps to engage the public in this process, including: holding fifteen (15) community meetings throughout the County, holding several meetings with a number of identified stakeholders, reaching out to municipalities, receiving feedback and direction from County Council members and Planning Commission members, and coordination with the City of Columbia, all of which occurred over a one year time frame; and

WHEREAS, the Richland County Planning Commission has recommended to County Council the adoption of an updated plan, said plan being dated December 1, 2014, and entitled "PLAN RICHLAND COUNTY"; and

WHEREAS, it appears to County Council that the Comprehensive Plan is comprised of all required elements, is proper in all other material respects, and that the adoption of the Plan is in the best interest of the County;

NOW, THEREFORE, pursuant to the authority granted by the Constitution and the General Assembly of the State of South Carolina, be it enacted by the County Council for Richland County as follows:

<u>SECTION I.</u> Pursuant to Section 6-29-530 of the Code of Laws of South Carolina 1976, as amended, Richland County Council does hereby adopt, approve, and ratify the December 1, 2014 Comprehensive Plan entitled "PLAN RICHLAND COUNTY", which is on file in the Planning and Development Services Department.

<u>SECTION II</u>. The "Southeast Richland Neighborhood Master Plan" (dated November 3, 2005), and the "Broad River Neighborhoods Master Plan" (dated July 6, 2006), and "The Renaissance Plan for the Decker Boulevard/Woodfield Park Area" (dated March 12, 2007), and the

"Candlewood Neighborhood Master Plan" (dated December 1, 2008), and the "Trenholm Acres/Newcastle Neighborhood Master Plan" (dated July 2008), and the "Crane Creek Neighborhood Master Plan" (dated May 2009), and the "Broad River Road Corridor and Community Master Plan" (dated August 2010), and the "Spring Hill Strategic Community Master Plan" (dated December 2013), and the "Lower Richland Strategic Community Master Plan" (dated December 2013) are all incorporated into the aforementioned "PLAN RICHLAND COUNTY" Comprehensive Plan and shall remain in full force and effect.

<u>SECTION III.</u> <u>Severability</u>. If any section, subsection, or clause of this ordinance shall be deemed to be unconstitutional or otherwise invalid, the validity of the remaining sections, subsections, and clauses shall not be affected thereby.

<u>SECTION IV.</u> <u>Conflicting Ordinances Repealed.</u> All ordinances or parts of ordinances in conflict with the provisions of this ordinance are hereby repealed.

SECTION V. Effective Date. This ordinance shall be enforced from and after , 2015.

SECTION v. Effective Date. This ordinance shall be emoreed from and after,						
	RICHLAND COUNTY COUNCIL					
	RICHLAND COUNTY COUNCIL					
	DV					
	BY:					
	Norman Jackson, Chair					
ATTEST THIS THE DAY						
OF, 2015.						
S. Monique McDaniels						
Clerk of Council						
Cloth of Country						

Approved As To LEGAL Form Only. No Opinion Rendered As To Content.

Public Hearing: December 16, 2014 (tentative)
First Reading: December 16, 2014 (tentative)
Second Reading:

RICHLAND COUNTY ATTORNEY'S OFFICE

Second Reading Third Reading:

RICHLAND COUNTY GOVERNMENT



Planning and Development Services Department

PLANNING DIRECTOR'S REPORT OF COUNCIL ACTIONS ZONING PUBLIC HEARING October 28, 2014 7:00 PM

Call to Order: Honorable Norman Jackson, Chair

Additions/Deletions to the Agenda: Tracy Hegler, Planning Director, stated that she had handed out copies of the proposed 2014 Comprehensive Plan to Council members, and that the Planning Commission would be reviewing this document at their November 5, 2014 meeting.

Adoption of the Agenda: Approved unanimously.

Map Amendments:

Case # 14-13 MA, Toby Ward, RS-LD to OI (2.9 acres), TMS # 07308-05-08, 1335 Elm-Abode Terrace: The public hearing was heard on July 22, 2014. The applicant stated that he would like to withdraw the current map amendment request and resubmit an application for PDD zoning. Council unanimously approved the withdrawal of this map amendment. ACTION: PLANNING

Case # 14-25 MA, John May, RU to RC (.22 acres), TMS # 15000-02-08, 10461 Wilson Boulevard: The public hearing was opened, and the applicant spoke in favor of the rezoning. The public hearing was closed. Council unanimously approved the rezoning request and gave first reading to the ordinance. ACTION: PLANNING, CLERK OF COUNCIL

Case # 14-26 MA, Eddie Roberts, M-1 to GC (.36 acres), TMS # TMS#22909-01-01, 10203 Two Notch Road.: The public hearing was opened, and the applicant spoke in favor of the rezoning. The public hearing was closed. Council unanimously approved the rezoning request and gave first reading to the ordinance. ACTION: PLANNING, CLERK OF COUNCIL

Case # 14-27 MA, Daryl Barnes, RS-LD to NC (.57 acres), TMS # 21710-01-01, 5430 Lower Richland Boulevard.: The public hearing was opened, and no one spoke. The public hearing was closed. Council unanimously deferred further action on this request until the November Zoning Public hearing. Council further directed that another public hearing be allowed in November. ACTION: PLANNING

Case # 14-28 MA, Thomas Crowther, RM-HD to GC (11.90 acres), TMS # 06110-04-05(p), 3533 Broad River Road: The public hearing was opened, and no one spoke. The

public hearing was closed. Council unanimously approved the rezoning request and gave first reading to the ordinance. Council further stated that the applicant could speak at the November 18, 2014 Council meeting prior to the ordinance receiving second reading. ACTION: PLANNING, CLERK OF COUNCIL

Council recessed at 7:20 p.m. in order to open the Special Called Council meeting scheduled for 7:15 p.m. Council reconvened the Zoning Public Hearing at 7:22 p.m.

Case # 14-30 MA, Ray O'Neal, RU to GC (.66 acres), TMS # 21800-05-06, 8505 Garners Ferry Road: The public hearing was opened, and no one spoke. The public hearing was closed. Council unanimously approved the rezoning request and gave first reading to the ordinance. ACTION: PLANNING, CLERK OF COUNCIL

Case # 14-31 MA, Bill Dixon, amended PDD (65.94 acres), TMS # 25800-03-40, Greenhill Parkway & Two Notch Road: The public hearing was opened, and the applicant spoke in favor of the rezoning. The public hearing was closed. Council unanimously approved the rezoning request and gave first reading to the ordinance. ACTION: PLANNING, CLERK OF COUNCIL

Adjournment: Council adjourned at 7:24 p.m.



Development Review Team Project for October 30, 2014 at 1:00 pm

Project #	Development	Location	Council District	Lots/ Units/ Square Feet	Acres
SD14-078	Wakefield Development S/D TMS # R28900-01-39 Sketch Plan	B/S of Jacobs Mill Pond Road	9	71	39.21
SD14-079	Hiller Road S/D TMS # R00400-01-03 Sketch Plan	428 Hiller Road Disapproved	1	73	37
SD14-082	Longreen Commercial S/D 17500-03-59 Preliminary Plan	W/S Longreen Partkway Disapproved	7	6	6.81

Development Review Team Members

Tracy Hegler, Planning Director
Geonard Price, Deputy Planning Director/Zoning Administrator
William Simon, Engineer II—Development Division Manager
Andrea Bolling, Floodplain Administrator
Carroll Williamson, Land Development Administrator
Miranda Spivey, Fire Marshal